

Sun City Safe [streets][business][foodcourt]




Sun City Safe Program:

- 1. Addressing impacts of COVID19
- 2. Proposed prototypes to pilot program
- 3. Proposed Program
- 4. Case studies from other cities
- 5. Program summary

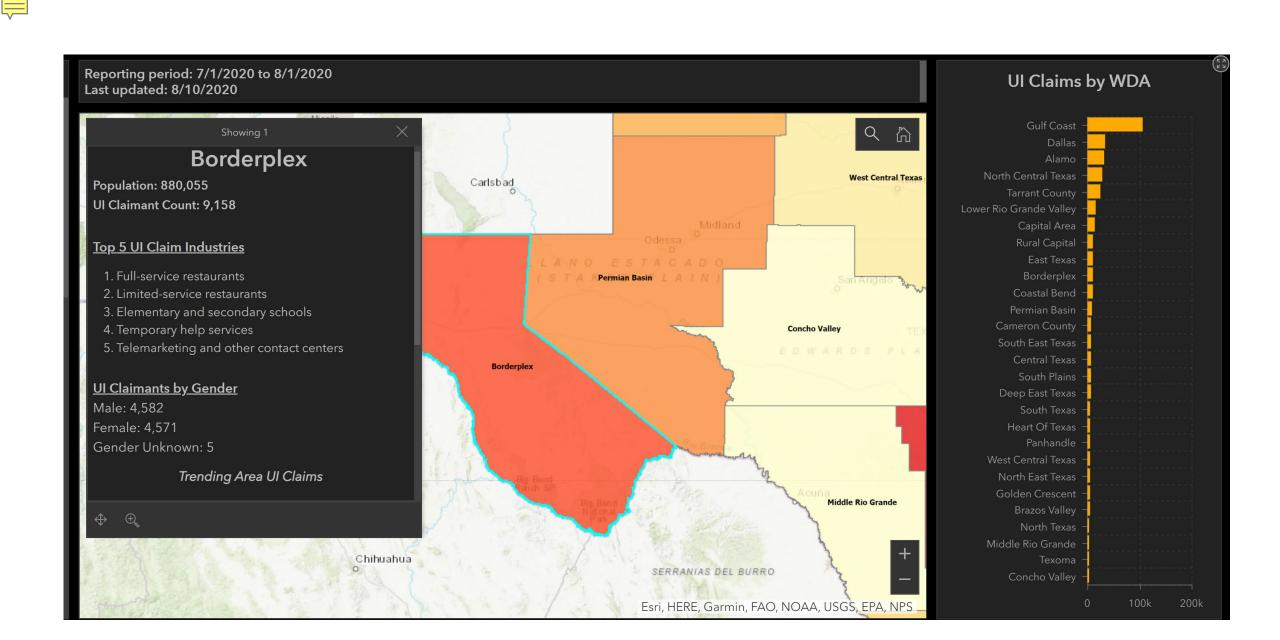
<u>Strategic Goals:</u>

Goal 1: Create an Environment Conducive to Strong Sustainable Economic Development

Goal 2: Set the Standard for a Safe and Secure City



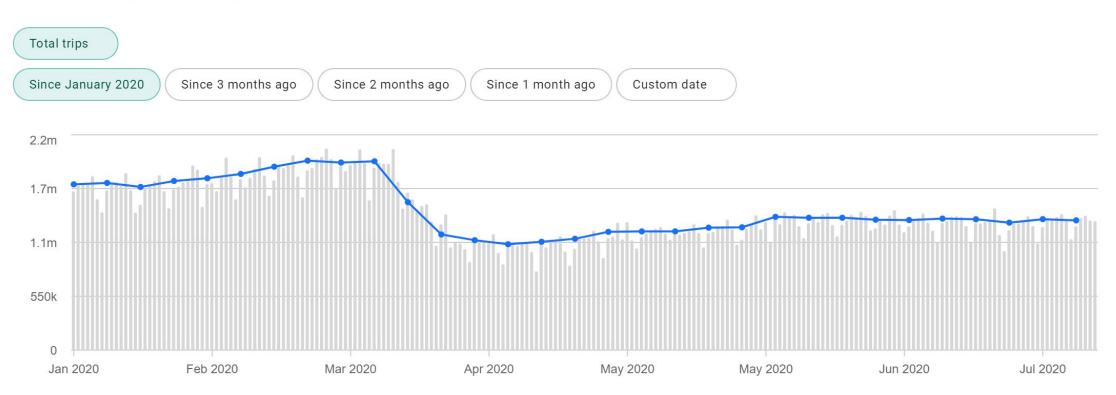
1. Addressing the impacts of COVID19





Total Trips

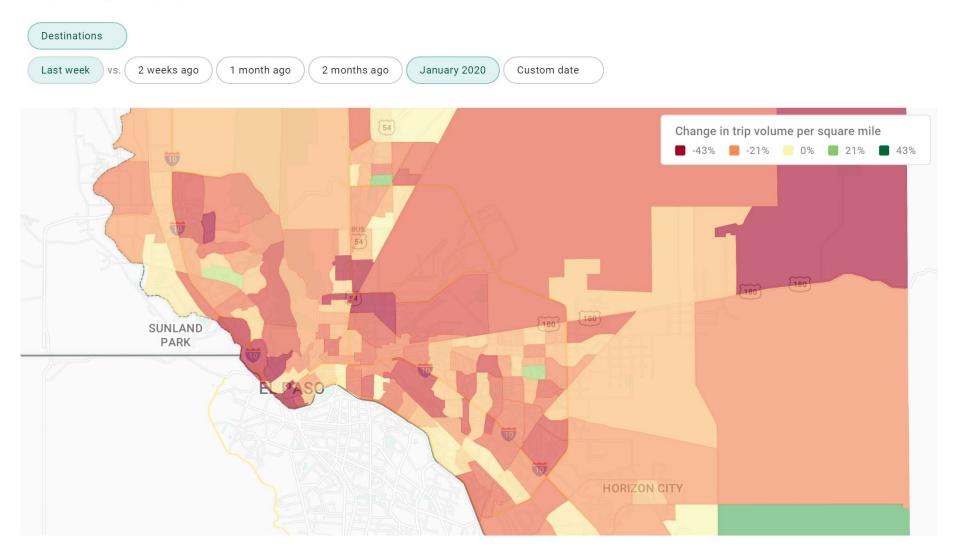
Average weekday trip volume over time





Change in Trip Volume

Change in average weekday trip volume, last week versus selected comparison week



COVID19 Impact to Society:



- 50% capacity only for Restaurant owners
- \$60M budget shortfall (sales tax revenue shortfall)
- Increased stress over quarantine, reduced social interactions
- Increased stress over the unknown economic environment
- Outdoor space safest environment for people to get exercise and active lifestyle to battle health impacts of pandemic

COVID19 Recovery Program:


• Stimulate Local Business

Ē

- Provide outdoor space for quarantine relief
- maintain Social Distancing guidelines



https://www.maths.ox.ac.uk/node/35371



2. Prototype Pilot Program

City Of El Paso Partners



COEP Planning and Inspections Department







COEP Streets and Maintenance Department



COEP Economic Development

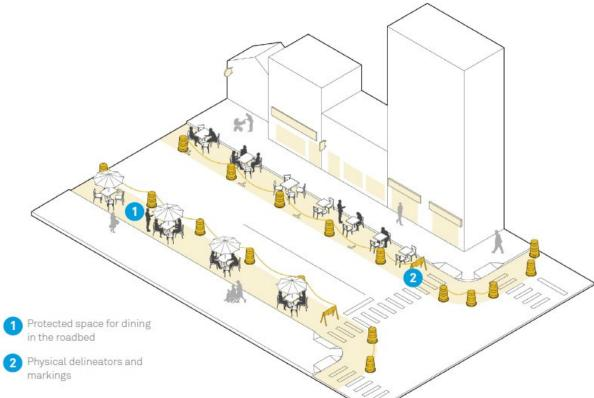


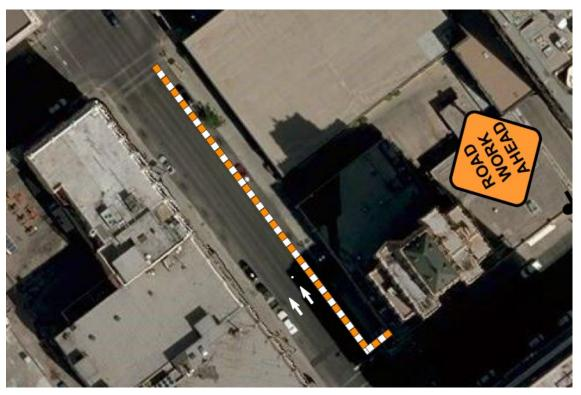
Prototypes

Prototype 1: ROW Cafe











R.O.W Cafe:

Stanton; between Mills and Texas

- Additional lane as space for outdoor seating
- 2-week trial

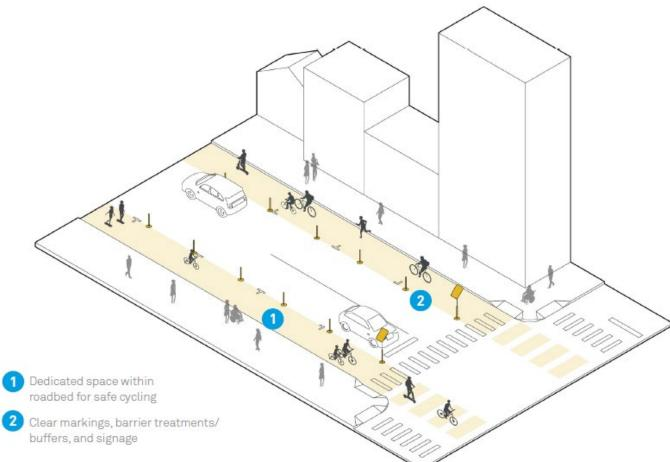




Prototypes

Prototype 2: Ped-way (pedestrian lanes)



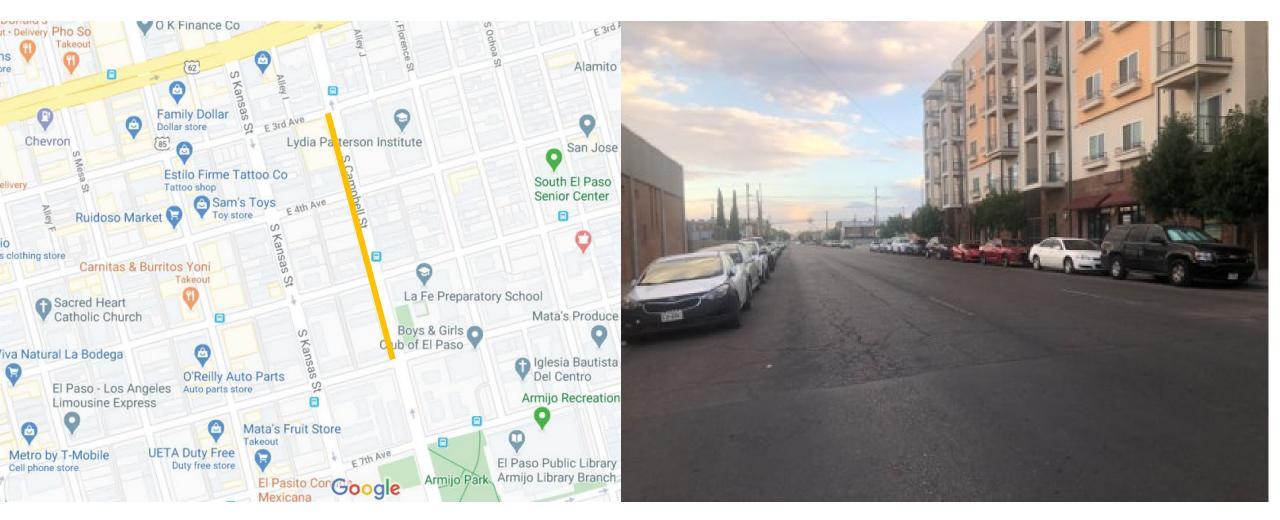







Ped-Way: Campbell; between 3rd and 6th

- Added outdoor space for commuting and physical activity
- 2-week trial







3. Proposed Program – available for all applicants

Proposed Pilot Program:

- Aligns with emergency order duration time, with sunset date or possible extension to be determined
- All eligible streets identified by CID planning and S&M that meet criteria
- All private properties may apply for inclusion
- All spaces proposed for public use need to submit for an application, whether private or publicly owned.









• [Streets]: Addressing any use of ROW for safe distancing practices; partial street closure + traffic lane reduction + more sidewalk space = shared streets.



 [Business]: Addressing any use of outdoor space within a private property for a business to offer for safe distancing practices;
reduced parking requirements + outdoor seating = increased capacity



[Food Court]: Addressing use of joint outdoor space for multiple restaurants or food trucks to offer their patron;

closed ROW/shared parking lots + shared outdoor seating = shared increased capacity





- [Streets]: Use of ROW for safe distancing practices for private property owners:
 - Ped-Way (Pedestrian lane) for recreational use, pedestrian or bicycling commuting
 - **ROW Cafe** for businesses to offer additional space for their patrons outside their establishment for a partial street closure of a block
 - Parking-parklets for businesses to use on-street parking spaces for additional outside space for patrons







- **[Business]**: Providing additional use of outdoor space within a private property for business owners
 - Off-street surface or garage parking within their properties for:
 - Additional dining space
 - Queuing for pick-up



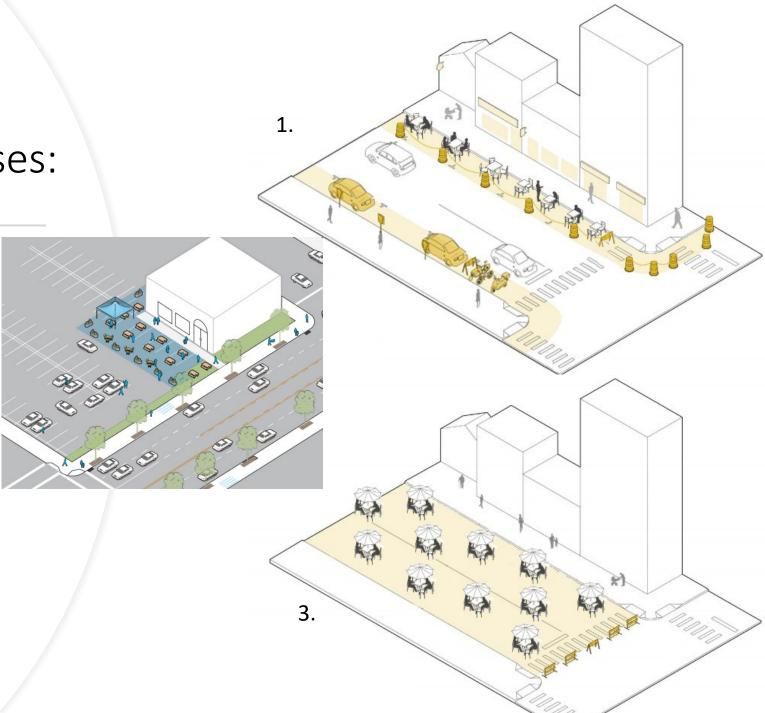


- **[Food Court]**: Providing use of joint outdoor space for multiple restaurants or food trucks to offer their patrons
 - Consolidated location on a partial street closure (on ROW)
 - Consolidated location on a shared off-street parking lot (within private property)

Pilot Program Accepted Uses:

2.

- Use of outdoor Space following CDC guidelines of tables 6' apart:
 - 1. The ROW adjacent/abutting private properties [streets]
 - 2. The parking abutting business within private parking; only to gain as much as original 100% capacity [business]
 - 3. The ROW to be used by group of businesses not directly adjacent/abutting [food court]



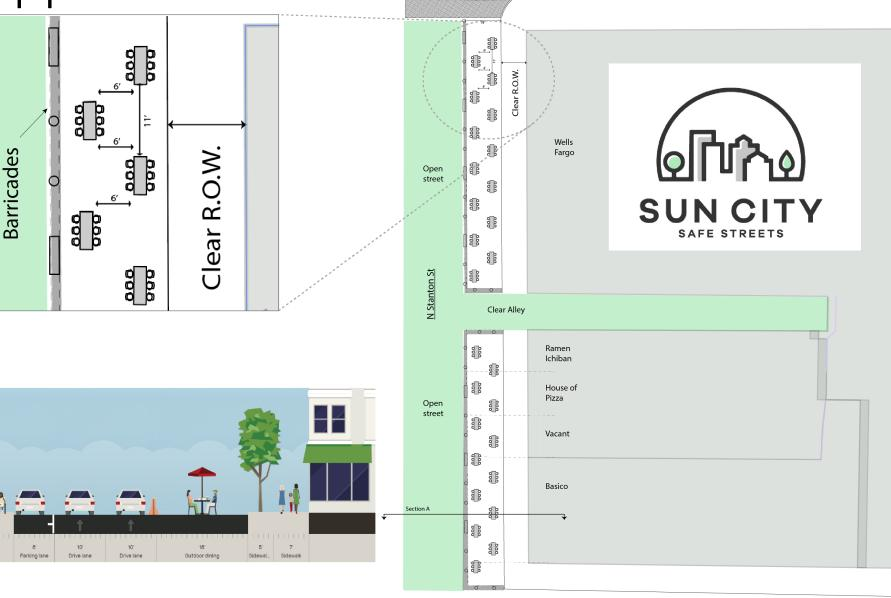
Pre-packaged application Process:

<u>E Mills Ave</u>

- No cost permit
- Eligibility criteria for streets
- Templates provided to allow for expedited review time
- Partial closure; shared street
- Pedestrian circulation path to be kept open

Section A

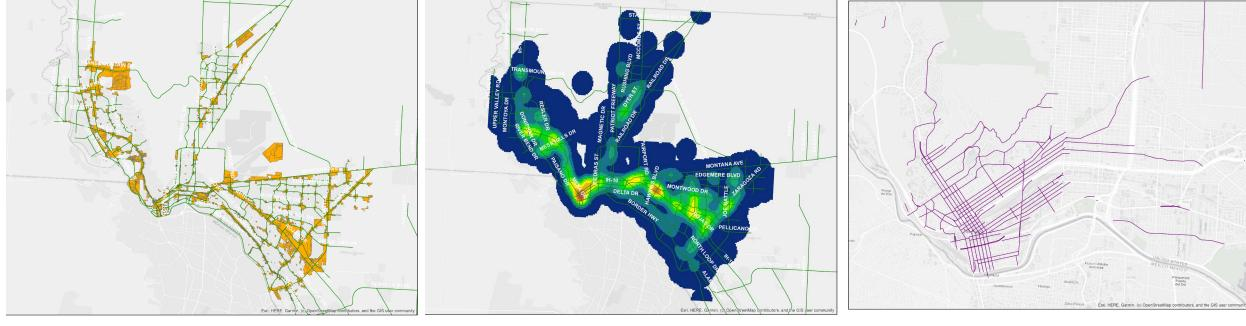
Barricades and prevetted TCP provided



Eligibility Criteria for Sun City Safe Streets ROW Cafe applications:

- Not obstructing bus stops
- Not on TxDOT ROW
- Not on Streetcar routes
- Min. 4 lane street





Commercially Zoned

Business Clusters

Speed Limit under 35 mph

Criteria for street selection may be added/removed/adjust as part of the program's evaluation

Downtown Eligible Sun City Safe Streets





Selection criteria for Ped-Ways:





Residential use



Within 500 feet of a trail/trailhead or ¼ mile of a park

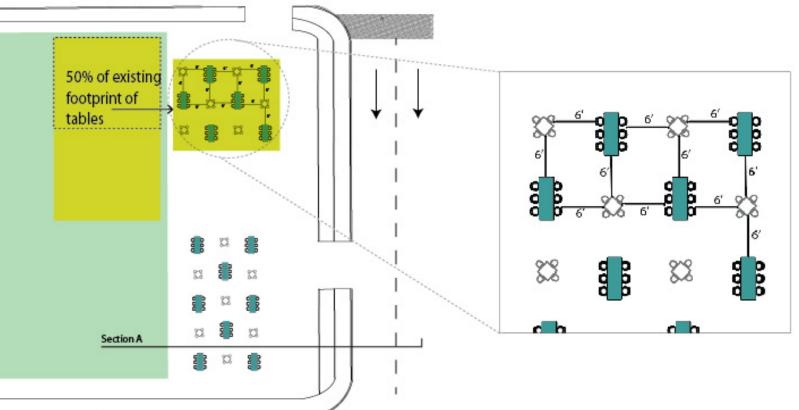



Speed limits under 35 miles per hour



Pre-packaged application Process:

- No cost permit
- Outdoor space in private property to allow additional uses
- Parking requirements waived
- 50% of indoor footprint patron capacity allowed, for max 100% total occupancy.
- Business provided furniture
- Vehicular and Fire access to establishment maintained

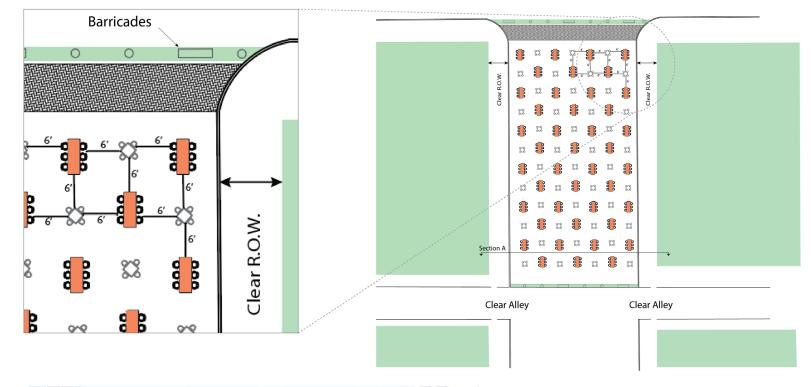






Pre-packaged application Process:

- No cost permit
- satellite location for participating applicants
- Full street closure in part of a block
- 6' social distancing CDC guideline enforced
- Circulation path to be kept open
- Physical structures to be limited





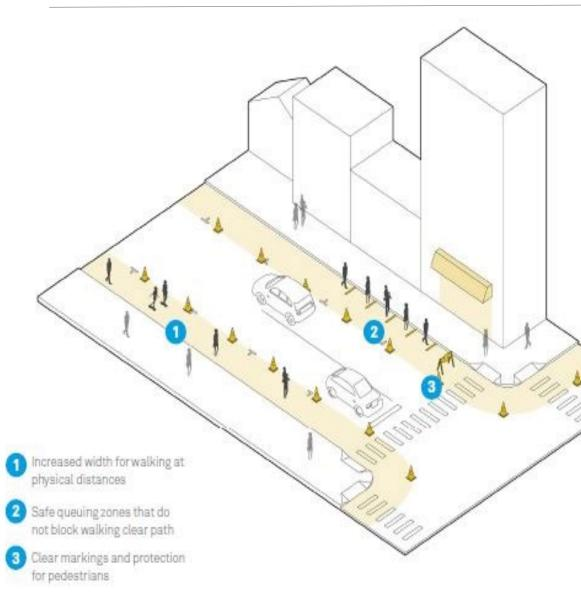


Proposed Pilot Program: Pre-packaged application Process:

- Applicants will need to coordinate waste disposal and clean-up after each use
- To-go and delivery models for patrons outside in the ROW
 - Disposable plates, cups and dinnerware outside
 - No glass or non-disposable items
 - No transactions on the ROW

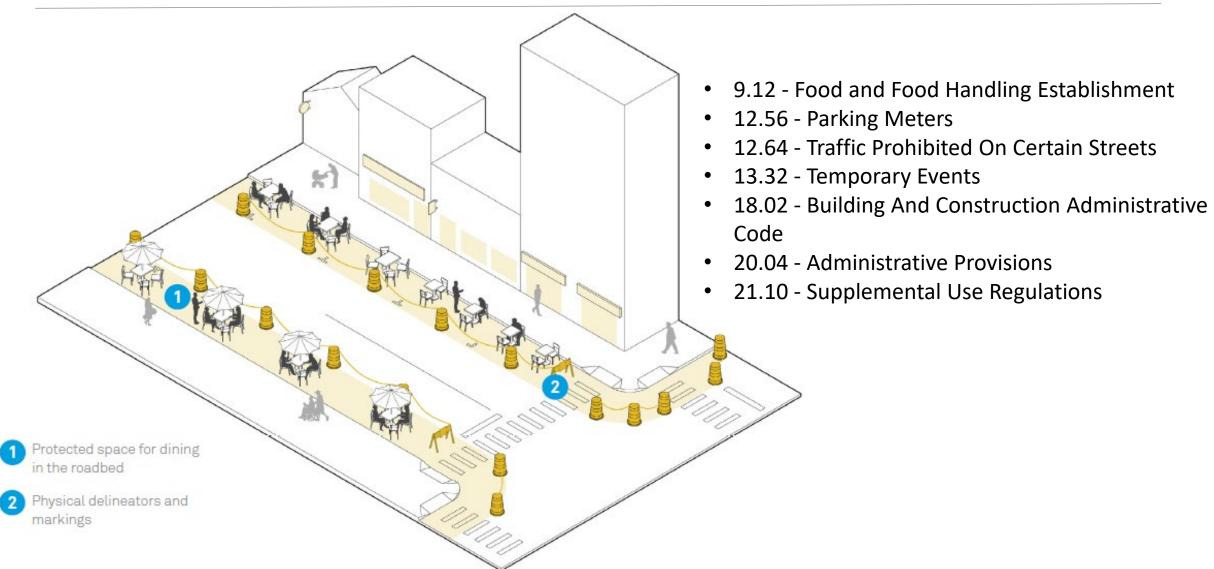


EP Municipal Code Sections Affecting Initiative:



- Chapter 13.38 SPECIAL EVENTS
 - 13.38.040 Permit application.
- 20.02.936 Sign, special event directional.
- 20.02.1076 Temporary events on public rights-of-way.
- <u>15.08.120 Special privilege licenses and permits.</u>
- 20.14.070 Parking reductions.
- <u>12.88.040 Schedule IV—Parking prohibited during certain</u> hours on certain streets.
- <u>13.24.200 Park and recreation facility use and fee</u> <u>authorization.</u>
- 12.30 TEMPORARY TRAFFIC CONTROL
 - <u>12.44 STOPPING, STANDING AND PARKING GENERALLY</u>
 - <u>12.36.030 Restricting direction at certain times.</u>
 - <u>12.88.150 Schedule XIV—Speed limits.</u>
 - 12.52 PARKING RESTRICTIONS ON CERTAIN STREETS
 - 12.68 Visiblity Obstructions
 - 12.76 Bicycles
- 13.20.060 Receiving and forwarding goods on sidewalks.

EP Municipal Code Sections Affecting Initiative (Cont'd):



Emergency Order to facilitate Sun City Safe Program:

- In Conjunction with the State Emergency Orders:
 - To-go and Delivery models
- Prototypes to refine Pilot program process
- Application through OSS:
 - Free / No permit fee
 - Meet pre-eligibility criteria for TCP template implementation
 - Indemnification waiver and insurance when applicable
 - Additional documentation per program use
- Applicants to pay for barricade rental

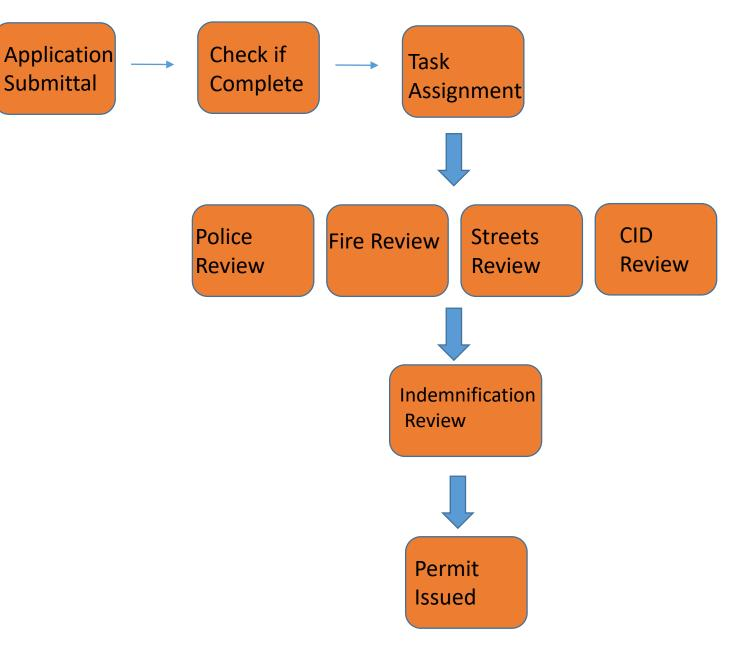


Sun City Safe Program Application Process



Applicants go online to check:

- Eligibility critieria
- Templates
- Additional documentation





4. Case Studies from Other Cities

Precedent for Slow Street Initiatives



Generally,

- City enabled pilot program
- Application requirements vary
- Most are at no cost
- Extents range from sidewalk, street, to private property

Texas

• Austin

Dallas

Houston

• Eligibility varies

Worldwide

- Bogota
- Toronto
- Vancouver
- Amsterdam

Nationwide

- Asheville
- Baltimore
- Charleston
- Charlotte
- Chattanooga
- Cincinnati
- Commerce City

- Dayton
- Denver
- Fremont
- Kansas City
- New York City
- Milwaukee
- Oakland


- Savannah
- Tampa

•

- Wet Hartford
 - San Antonio

•

•





Dallas, TX



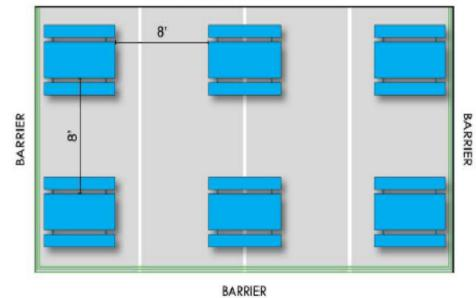


CITY of CHARLOTTE

TEMPORARY OUTDOOR DINING GUIDELINES

Charlotte, NC

Dining Spacing Using 4 Standard 90° Parking Spaces (9'x18'-6")

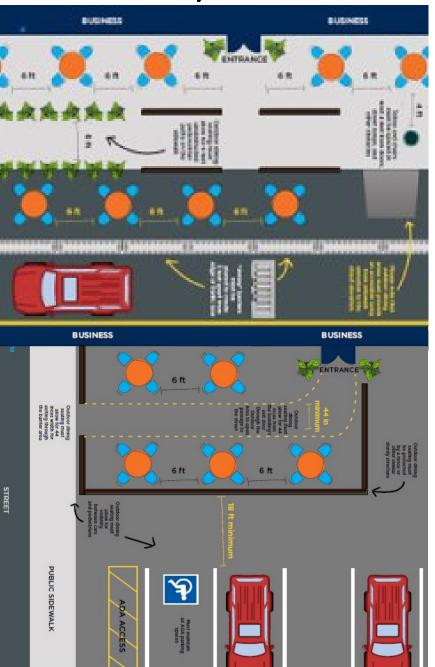


5'X6' PICNIC TABLE SPACING


City of Cincinnati

REIGNITE CINCY ECONOMIC RECOVERY PLAN

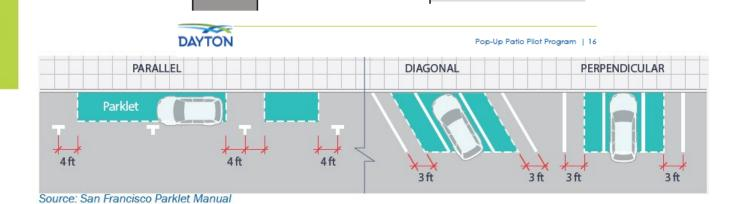
Cincinnati, OH



GUIDE FOR EXPANDED RESTAURANT SPACE May 13, 2020



Application Guidebook



10'

meter

public sidewalk

Business



June 2020



Milwaukee, WI





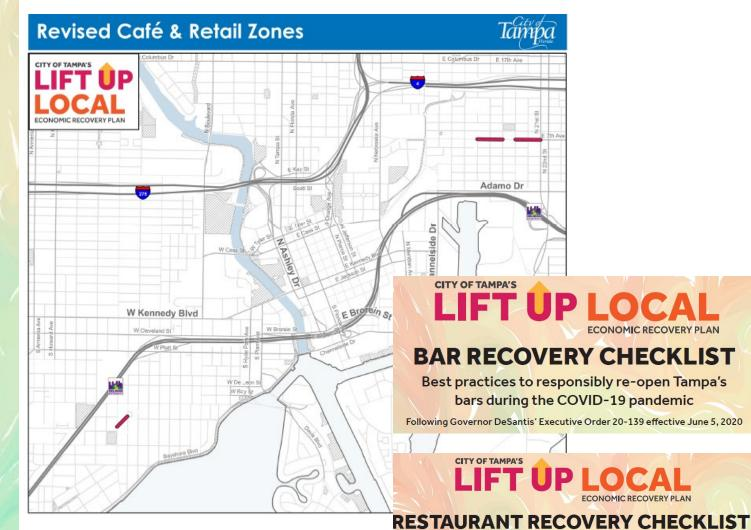
City of Milwaukee Administration Guidelines for Active Streets for Businesses Program

CITY OF TAMPA'S

LIFTUP LOCAL ECONOMIC RECOVERY PLAN

A Guide for Expanded Restaurant + Retail Space

Tampa, FL



Best practices to responsibly re-open Tampa's restaurants during the COVID-19 pandemic

Following Governor DeSantis' Executive Order 20-139 effective June 5, 2020

Revised 6.9.2020



5. Program Summary

Sun City Safe Program Summary:



- Sun City Safe program coordinated as an expedited permit type in response to COVID 19:
 - Pilot process coordinated with multiple user departments
- City Pilot Prototypes to test-run initiative and finalize application and administrative process:
 - Ped-lane on Campbell Street (between 3rd and 6th)
 - ROW Café on Stanton (between Mills and Texas)
- Language in emergency order included to launch Pilot Sun City Safe Program throughout city
- Coordination with Economic Development to identify funding and economic assistance for applicants