

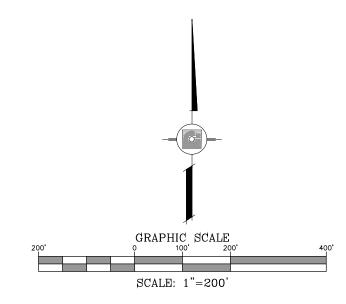
SMART CODE APPLICATION

EL PASO, TEXAS CODE OF ORDINANCES TITLE 21 APPLICATION.

MONTECILLO ESTATES
UNIT 3 - SENIOR HOUSING

## TABLE OF CONTENTS

- PAGE 2 AERIAL
- PAGE 3 EXISTING ZONING
- PAGE 4 PROJECT SIZE & BOUNDARY
- PAGE 5 TRANSECT ZONE ALLOCATION
- PAGE 6 THOROUGHFARE ASSIGNMENTS
- PAGE 7 WARRANT & VARIANCE REQUESTS



LEGEND:

PROJECT BOUNDARY

PAGE 1



CONDE INC.
REIGISTRATION No. F-2321

ENGINEERIND / PLANNIND
SURVEYIND / GPS

6080 SURETY DR. STE 100
EL PASO, TEXAS 79906
PH. # 592-0283 FAX # 592-0286

NOVEMBER 9, 2011

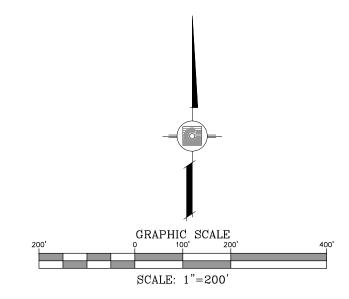


## AERIAL

AN AERIAL OF MONTECILLO ESTATES UNIT 3-SENIIOR HOUSING LOCATION IS SITUATED ABUTTING EXISTING RESIDENTIAL, OFFICE AND MEDICAL USES.

	LINE TABLE							
	LIŅE	INE LENGTH BEARING						
	L1	102.353	N79*38'51.50"W					
ſ	L2	25.000	N59'21'15.68"W					
ľ	L3	60.783	N61°35'02.37"W					

		CURVE TABLE							
	CURVE	RADIUS	LENGTH	TANGENT	CHORD	BEARING	DELTA		
ſ	C1	668.00'	236.60'	119.55'	235.36	N69°30'04"W	2017'36"		



LEGEND:

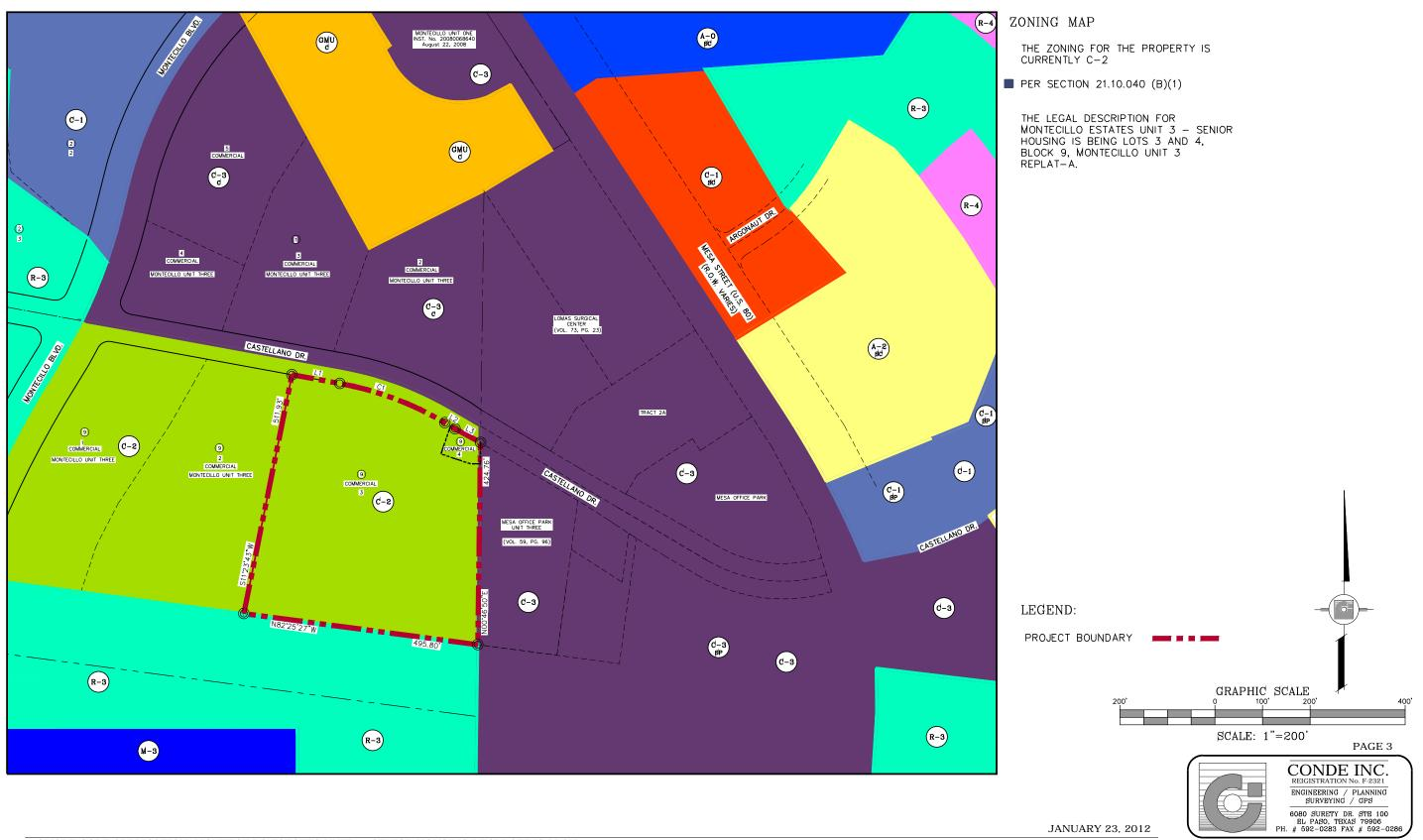
PROJECT BOUNDARY

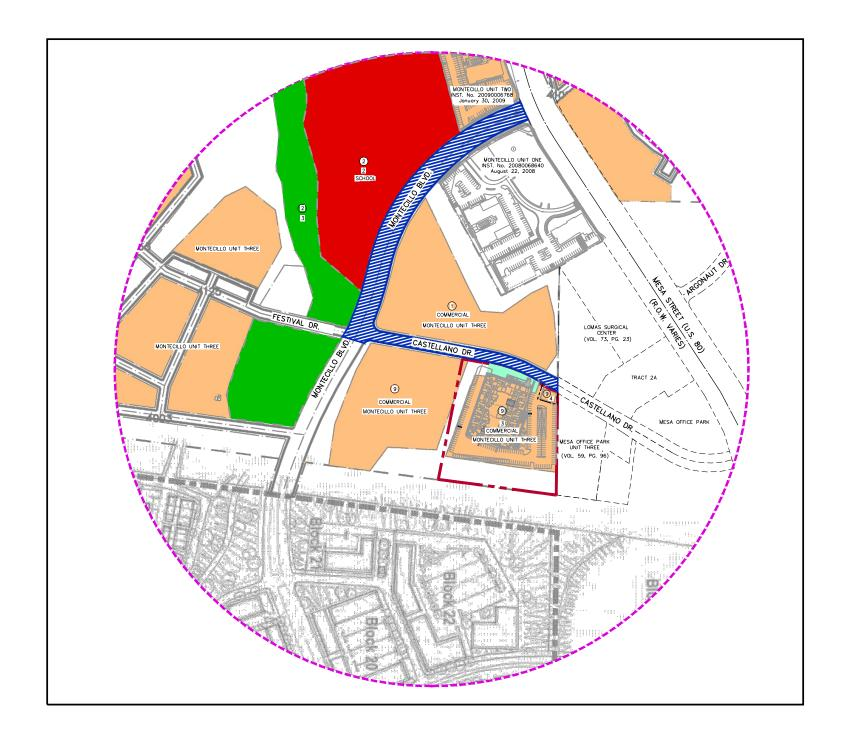
PAGE 2



CONDE INC.
REIGISTRATION No. F-2321
ENGINEERING / PLANNING
SURVBYING / GPS
6080 SURETY STE 100
BL PASO. TEXAS 79906
PH. # 592-0283 FAX # 592-0286

NOVEMBER 9, 2011

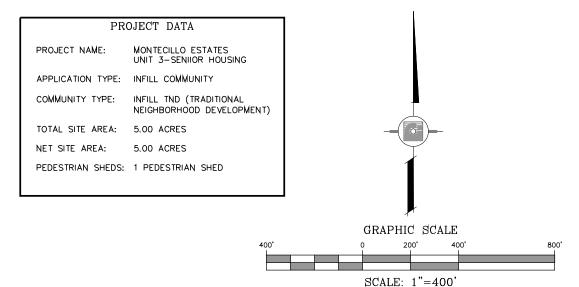


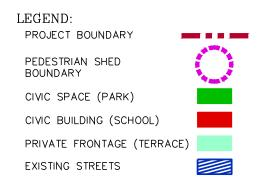


#### PROJECT SIZE & BOUNDARY

- IDENTIFY APPLICATION TYPE (SEE BELOW)
- IDENTIFY PEDESTRIAN SHED(S)

  (PEDESTRIAN SHED REQUIREMENTS FOR INFILL TND ARE SET FORTH IN SECTION 21.40.020)
- IDENTIFY COMMUNITY TYPE (SEE BELOW)
- IDENTIFY PROJECT BOUNDARIES BASED ON PEDESTRIAN SHED.
- SPECIAL DISTRICTS: NONE
- IDENTIFY CIVIC ZONE AS SET FORTH IN SECTION 21.40.040
- PRIVATE FRONTAGE AS SET FORTH IN SECTION 21.20, TABLE 7C

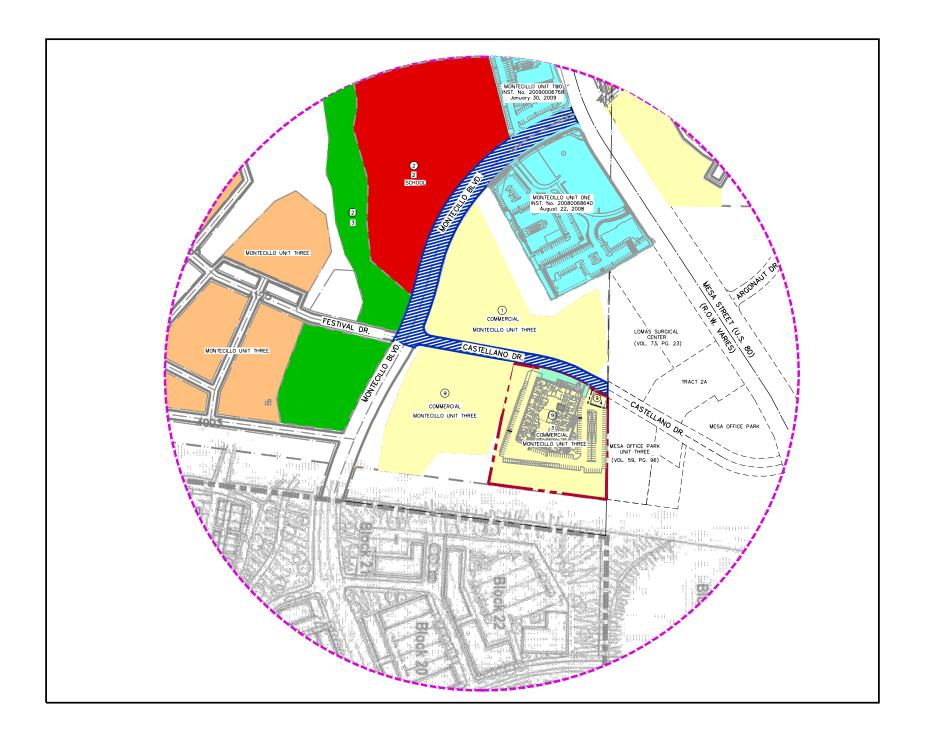




PAGE 4

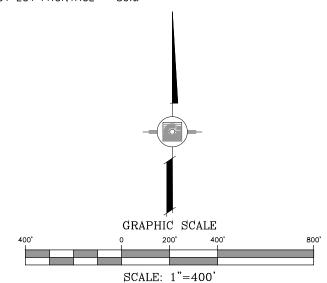


NOVEMBER 9, 2011



### TRANSECT ZONE ALLOCATION: T40

- COMPLIANCE WITH TRANSECT ZONE ALLOCATION REQUIREMENTS AS SET FORTH IN SECTION 21.40.030.
- COMPLIANCE WITH FRONTAGE BUILDOUT FOR T40 TO BE 80% MINIMUM AS SET FORTH IN SECTION 21.80 (TABLE 14: SUMMARY TABLE). CALCULATION AS FOLLOWS:
- a.) PRINCIPAL BUILDING LOT FRONTAGE WIDTH = 424.73' LESS SLOPE & EASEMENT OF 122.10' = 302.63', LESS FUTURE BUILDING LOT OF 72' = 230.63' NET LOT FRONTAGE PRINCIPAL. BUILDING = 184.50' DIVIDED BY LOT FRONTAGE = 80%.
- b.) FUTURE BUILDING LOT FRONTAGE WIDTH = 72' FUTURE BUILDING = 57.60' DIVIDED BY LOT FRONTAGE = 80%.



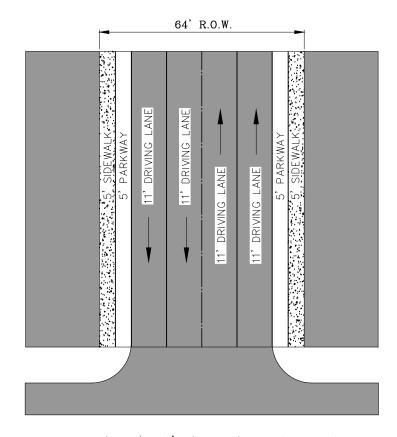


CONDE INC. ENGINEERING / PLANNING SURVEYING / GPS

6080 SURETY DR. STE 100 EL PASO, TEXAS 79906 PH. # 592-0283 FAX # 592-0286

PAGE 5

DECEMBER 6, 2011



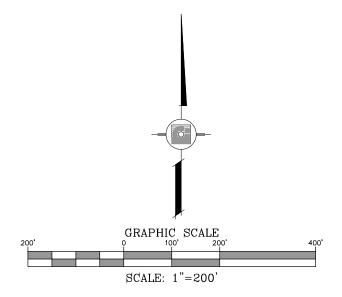
EXISTING 64' COLLECTOR ARTERIAL

# THOROUGHFARE ASSIGNMENTS (N/A)

## NOTES:

PAVEMENT WIDTH INCLUDES CURB AND GUTTER WHERE PRESENTED, AND IS MEASURED FROM FACE OF CURB TO FACE OF CURB.

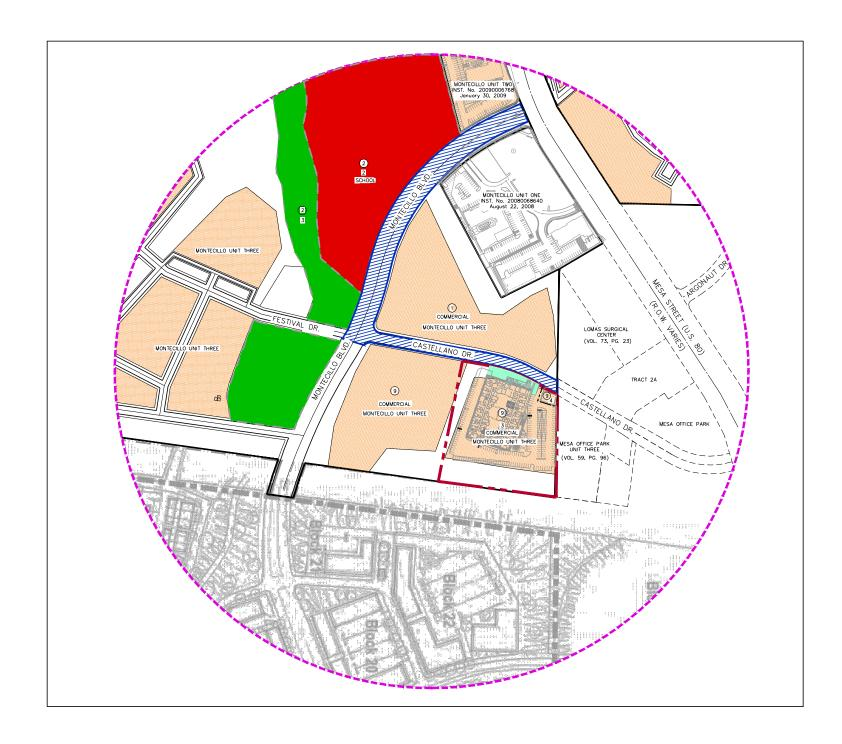
EXISTING COLLECTOR ARTERIAL (PLATTED WITHIN MONTECILLO ESTATES UNIT 3)



PAGE 6



CONDE INC.
REIGISTRATION No. F-2321
BNGINEERING / PLANNING
SURVEYING / GPS
6080 SURETY DR. STE 100
BL PASO, TEXAS 79906
PH. # 592-0283 FAX # 592-0286

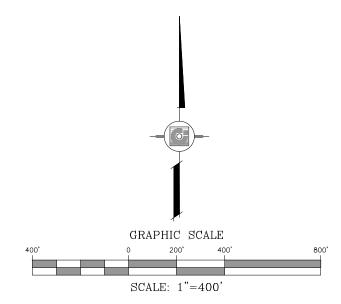


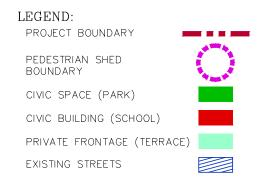
## WARRANT & VARIANCE REQUESTS

NOTES:

THE APPLICATION IS COMPLIANT WITH CHAPTER 21 PENDING THE FOLLOWING WARRANT AND VARIANCES.

VARIANCE REQUEST FOR REQUIRED FRONT SETBACK O' TO 12' MAXIMUM AS SET FORTH IN SECTION 21.80.030, SUMMARY TABLE 14. VARIANCE FOR THE FRONT SETBACK TO BE NO MORE THAN 45' DUE TO TOPOGRAPHIC (25% TO 40% SLOPES) CONSTRAINTS PER TITLE 21.10.050.





CONDE INC.
REIGISTRATION No. F-2321
ENGINEERING / PLANNING
SURVEYING / GPS
6080 SURRETY DR. STE 100
EL PASO. TEXAS 79906
PH. # 592-0283 FAX # 592-0286

PAGE 7

DECEMBER 14, 2011