

SMARTCODE APPLICATION EL PASO, TEXAS

METRO 31
DEVELOPMENT
REGULATING PLAN

PREPARED FOR THE CITY OF EL PASO 25 MAY 2018

ADJUSTMENTS PREPARED BY CITY OF EL PASO
15 MARCH 2019



Project Team

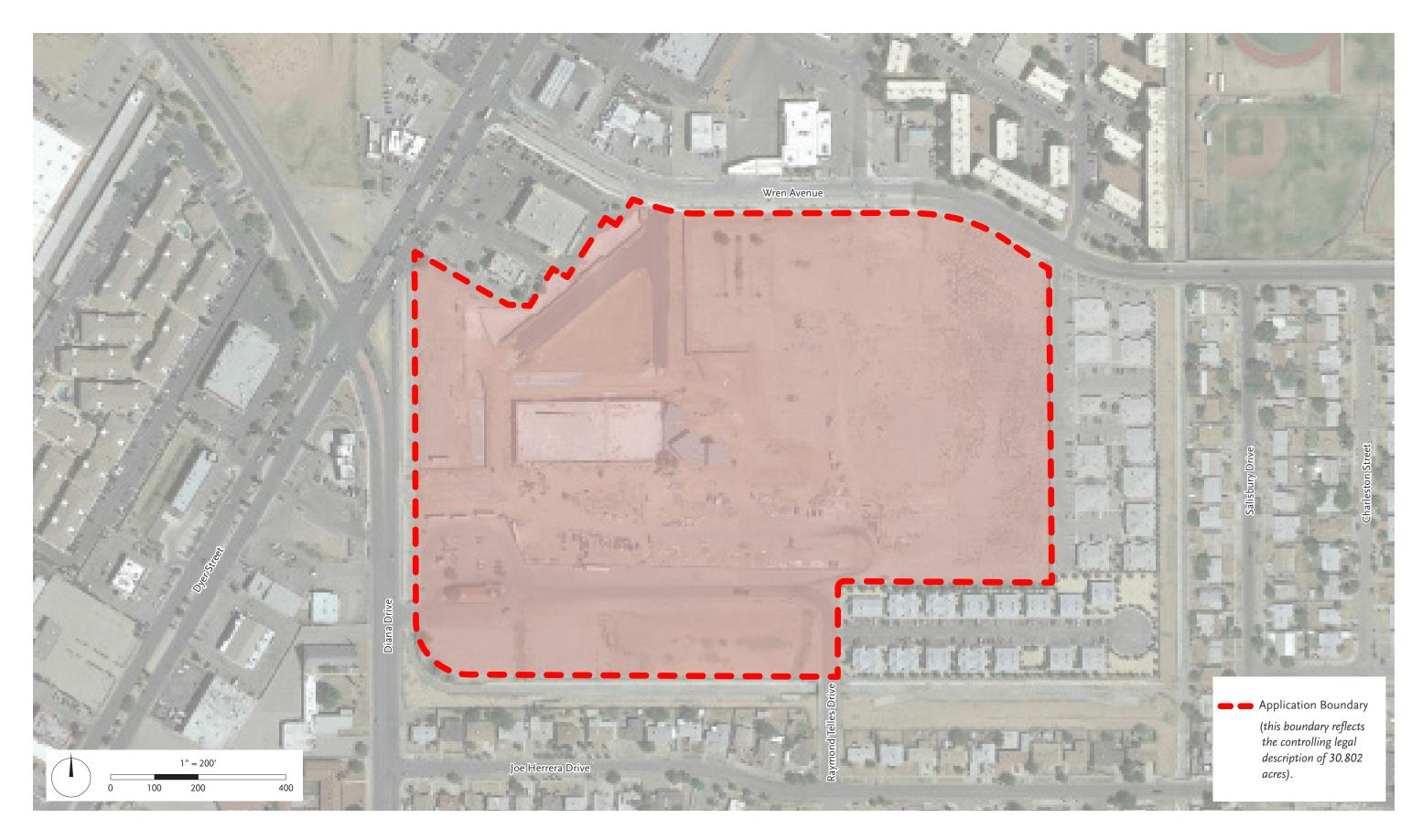
Lead Consultant
Moule & Polyzoides
Architects and
Urbanists
Stefanos Polyzoides
Vinayak Bharne
Juan Gomez-Novy
Stephanie Escobar
Laura Haymond



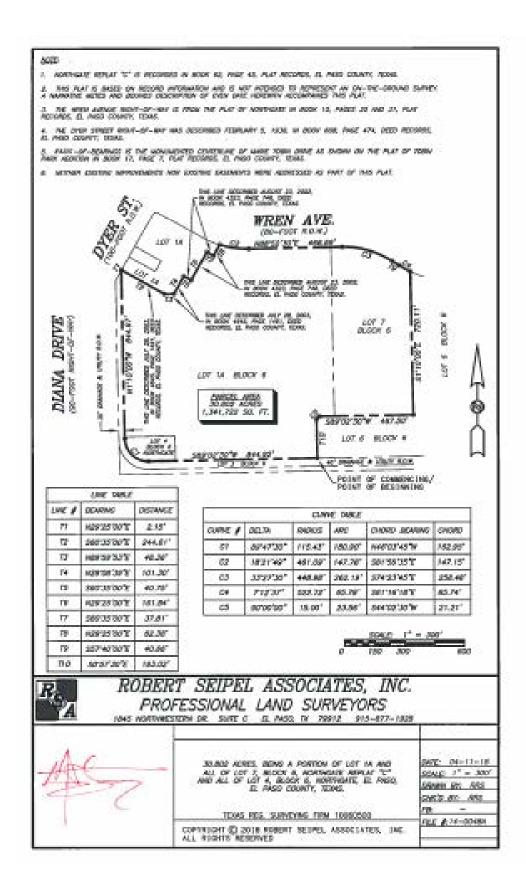
Site Location

Table Of Contents

Site Aerial	3
Legal Description	4
Existing Zoning	5
Site Plan (Including Project Boundary & Developable Area)	6
Transect Zone Allocation	7
Thoroughfare Assignment	8
Thoroughfare Standards	9
Pedestrian Passages	12
Maximum Block Size	13
Civic Space and Buildings	14
Playgrounds	15
Special Requirements	16
Black and White Copy for Recording	17

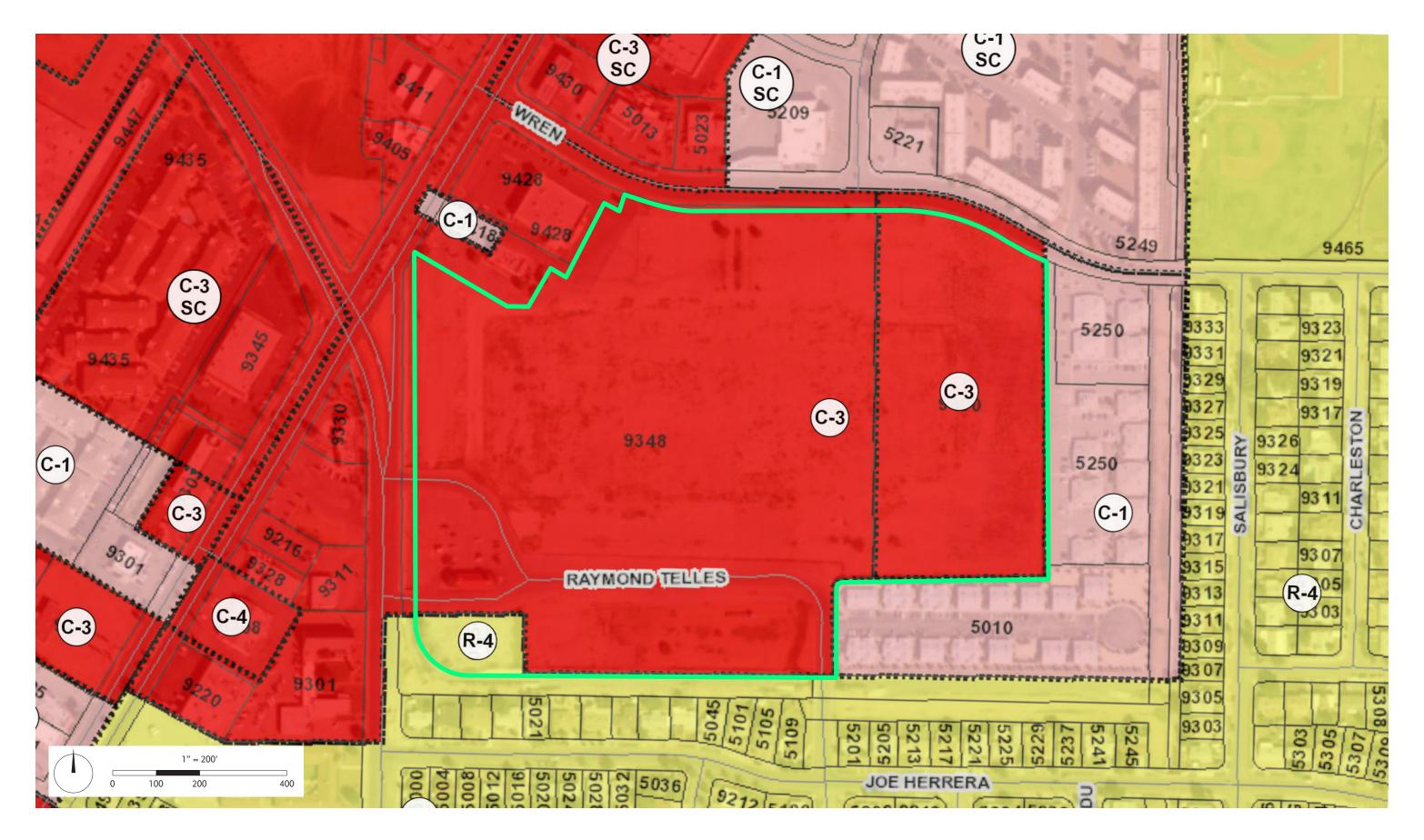


SITE AERIAL

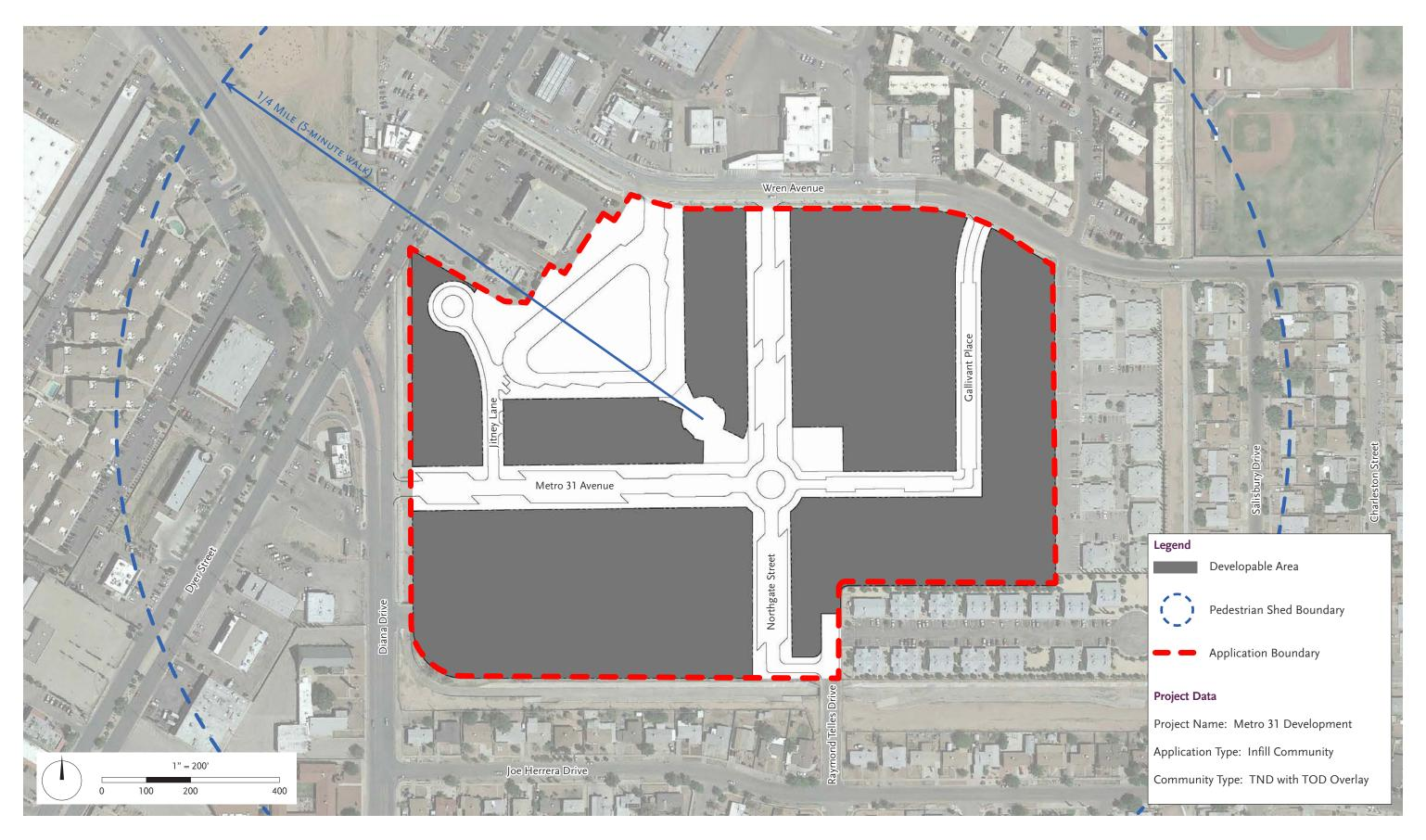


Legal	Acreage
A parcel of land being a portion of Lot 1A and all of Lot 7, Block 6, Northgate Replat "C" and all of Lot 4, Block 6, Northgate, El Paso, El Paso County, Texas.	30.802
Total Acreage	30.802

LEGAL DESCRIPTION



EXISTING ZONING

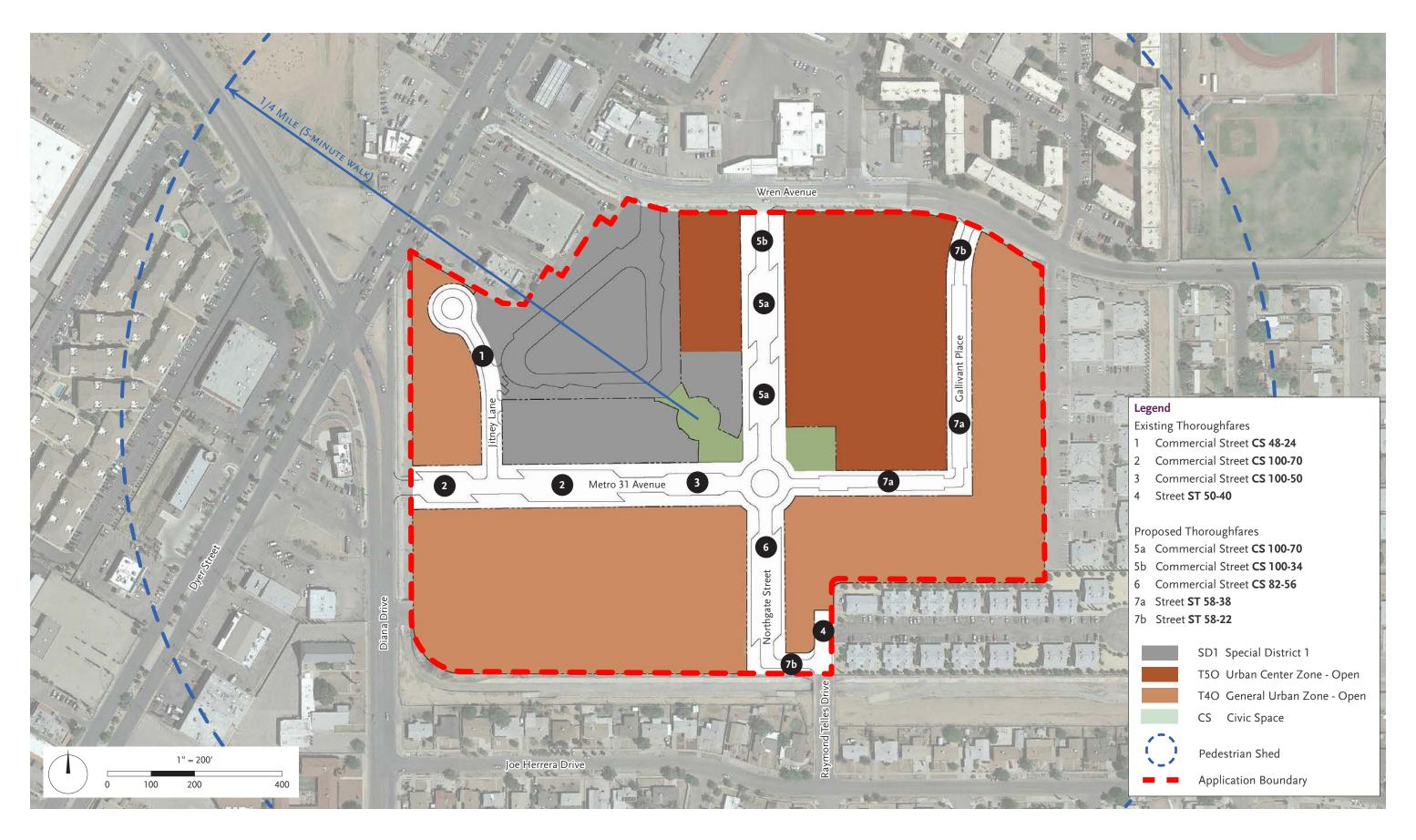


SITE PLAN
(INCLUDING PROJECT BOUNDARY & DEVELOPABLE AREA)



METRO 31 DEVELOPMENT REGULATING PLAN
25 MAY 2018
© MOULE & POLYZOIDES, ARCHITECTS AND URBANISTS
ADJUSTMENT: 15 MARCH 2019; ADJUSTMENTS BY CITY OF EL PASO

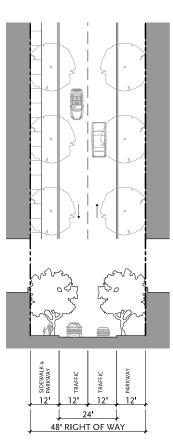
TRANSECT ZONE ALLOCATION



Notes:

- 1. Pavement width includes gutter where present, and is measured from outside face of curb to outside face of curb.
- 2. For thoroughfares with multiple transect zones, public frontage types will be specific to the respective transect zone.
- 3. Proposed changes indicated in red text with original standard enclosed in brackets [].





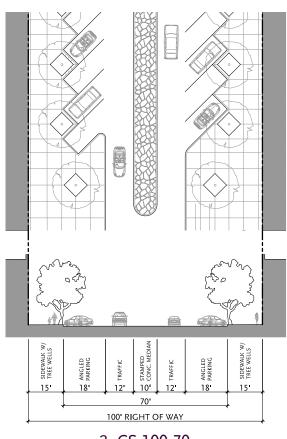
1. CS 48-24 (Modification of CS 60-34)



Curb

Trees

n/a

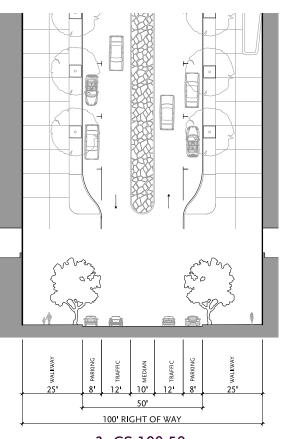


2. CS 100-70 (Modification of CS 100-64)

SD1 T4O



Commercial Street
SD1, T4O,
100 feet
70 feet [64 feet]
Slow
25 mph
9.3 seconds [8.5 seconds]
2
Both sides angled at 18 feet [17 feet] marked
10 feet
Forecourt, Shopfront, Gallery, Arcade, Common Entry
15 foot [18 feet] conc.
6x6 [4x4] foot tree well
Curb
Trees
n/a

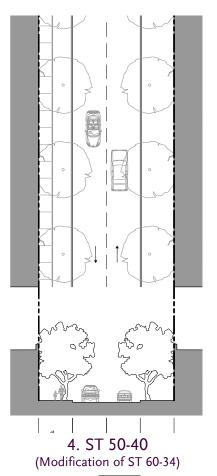


3. CS 100-50 (Modification of CS 80-44)



T4O

SD1 T4O
Commercial Street
SD1, T4O,
100 feet [80 feet]
50 feet [44 feet]
Slow
25 mph
9.1 seconds [8 seconds]
2
Both sides parallel at 8 feet marked
15 feet [10 feet]
Forecourt, Shopfront, Gallery, Arcade, Common Entry
25 foot [18 feet] conc.
6x6 [4x4] foot tree well
Curb
Trees
n/a



T40

Street
T4O
50 feet [60 feet]
40 feet [34 feet]
Slow
20 mph
8.1 seconds [9.7 seconds]
2
Both sides at 8 feet [7 feet]marked
15 feet
Arcade, Gallery, Shopfront, Stoop

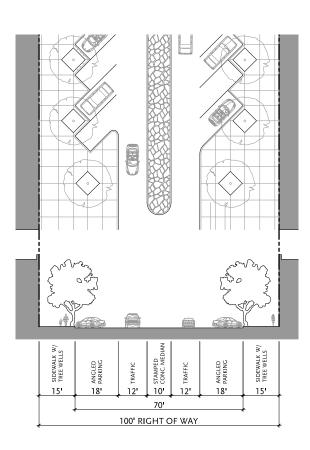
5 foot [6 foot] sidewalk None [7 foot continuous parkway] Curb Trees n/a

THOROUGHFARE STANDARDS

Notes:

- Pavement width includes gutter where present, and is measured from outside face of curb to outside face of curb.
- 2. For thoroughfares with multiple transect zones, public frontage types will be specific to the respective transect zone.
- 3. Proposed changes indicated in red text with original standard enclosed in brackets [].



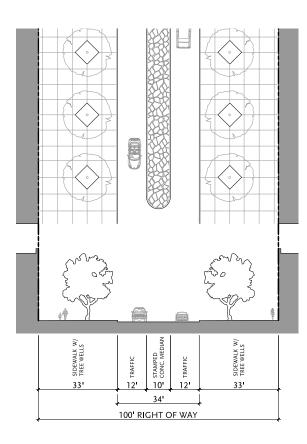


5a. CS 100-70 (Modification of CS 100-64)

SD1 T50

351	
Commercial Street	
SD1, T50	
100 feet	
70 feet [64 feet]	
Slow	
25 mph	
9.3 seconds [8.5 seconds]	
2	
Both sides angled at 18 feet [17 feet] marked	
10 feet	
Forecourt, Shopfront, Gallery, Arcade, Common Entry	
15 foot [18 foot] conc.	
6x6 [4x4] foot tree well	
Curb	
Trees	
n/a	
·	

^{*} Thoroughfare Type 5a built to be consistent with existing Thoroughfare Type 2b design.

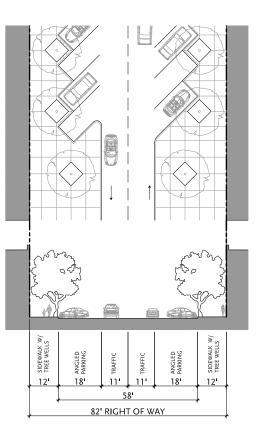


5b. CS 100-34 (Modification of CS 100-64)

T5O

Commercial Street
T5O
100 feet
34 feet [64 feet]
Slow
25 mph
4.5 seconds [8.5 seconds]
2
None [Both sides angled at 17 feet marked]
10 feet
Forecourt, Shopfront, Gallery, Arcade, Common Entry
33 foot [18 foot] conc.
6x6 [4x4] foot tree well
Curb
Trees
n/a

^{*} Thoroughfare Type 5b is the portion of Thoroughfare
Type 5a near Wren Avenue



6. ST 82-58 (Modification of CS 80-54)

T40

^{*} Modified to accommodate Sun Metro Buses

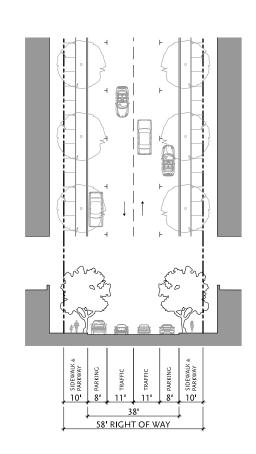
THOROUGHFARE STANDARDS

(PROPOSED STREETS)

Notes:

- 1. Pavement width includes gutter where present, and is measured from outside face of curb to outside face of curb.
- 2. For thoroughfares with multiple transect zones, public frontage types will be specific to the respective transect zone.
- 3. Proposed changes indicated in red text with original standard enclosed in brackets [].

Thoroughfare Type
Transect Zone Assignment
Right-of-Way
Pavement Width
Movement
Design Speed
Pedestrian Crossing Time
Traffic Lanes
Parking Lanes
Curb Radius
Public Frontage Type
Walkway Type
Planter Type
Curb Type
Landscape Type
Transportation Provision



7a. ST 58-38 (Modification of ST 60-34)

T4O T50	

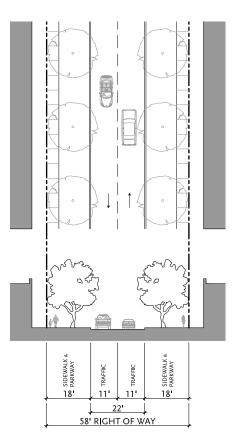
Street
T40, T5O
58 feet [60 feet]
38 feet [34 feet]
Slow
20 mph
10.8 seconds [9.7 seconds]
2

15 feet
Terrace/ Lightwell, Forecourt, Stoop, Shopfront
Gallery, Arcade, Common Entry

Both sides at 8 feet [7 feet] marked

5 foot [6 foot] sidewalk
5 foot [7 foot] continuous parkway
Curb
Trees
n/a

^{*} Modified to accommodate Sun Metro Buses



7b. ST 58-22 (Modification of ST 60-34)

T5O

Street T5O 58 feet [60 feet] 22 feet [34 feet] Slow 20 mph 6.3 seconds [9.7 seconds] 2 None [Both sides at 7 feet marked] 15 feet Terrace/ Lightwell, Forecourt, Stoop, Shopfront, Gallery, Arcade, Common Entry 5 foot [6 foot] sidewalk 13 foot [7 foot] continuous parkway Curb	130	
58 feet [60 feet] 22 feet [34 feet] Slow 20 mph 6.3 seconds [9.7 seconds] 2 None [Both sides at 7 feet marked] 15 feet Terrace/ Lightwell, Forecourt, Stoop, Shopfront, Gallery, Arcade, Common Entry 5 foot [6 foot] sidewalk 13 foot [7 foot] continuous parkway	Street	
22 feet [34 feet] Slow 20 mph 6.3 seconds [9.7 seconds] 2 None [Both sides at 7 feet marked] 15 feet Terrace/ Lightwell, Forecourt, Stoop, Shopfront, Gallery, Arcade, Common Entry 5 foot [6 foot] sidewalk 13 foot [7 foot] continuous parkway	T5O	
Slow 20 mph 6.3 seconds [9.7 seconds] 2 None [Both sides at 7 feet marked] 15 feet Terrace/ Lightwell, Forecourt, Stoop, Shopfront, Gallery, Arcade, Common Entry 5 foot [6 foot] sidewalk 13 foot [7 foot] continuous parkway	58 feet [60 feet]	
20 mph 6.3 seconds [9.7 seconds] 2 None [Both sides at 7 feet marked] 15 feet Terrace/ Lightwell, Forecourt, Stoop, Shopfront, Gallery, Arcade, Common Entry 5 foot [6 foot] sidewalk 13 foot [7 foot] continuous parkway	22 feet [34 feet]	
6.3 seconds [9.7 seconds] 2 None [Both sides at 7 feet marked] 15 feet Terrace/ Lightwell, Forecourt, Stoop, Shopfront, Gallery, Arcade, Common Entry 5 foot [6 foot] sidewalk 13 foot [7 foot] continuous parkway	Slow	
2 None [Both sides at 7 feet marked] 15 feet Terrace/ Lightwell, Forecourt, Stoop, Shopfront, Gallery, Arcade, Common Entry 5 foot [6 foot] sidewalk 13 foot [7 foot] continuous parkway	20 mph	
None [Both sides at 7 feet marked] 15 feet Terrace/ Lightwell, Forecourt, Stoop, Shopfront, Gallery, Arcade, Common Entry 5 foot [6 foot] sidewalk 13 foot [7 foot] continuous parkway	6.3 seconds [9.7 seconds]	
15 feet Terrace/ Lightwell, Forecourt, Stoop, Shopfront, Gallery, Arcade, Common Entry 5 foot [6 foot] sidewalk 13 foot [7 foot] continuous parkway	2	
Terrace/ Lightwell, Forecourt, Stoop, Shopfront, Gallery, Arcade, Common Entry 5 foot [6 foot] sidewalk 13 foot [7 foot] continuous parkway	None [Both sides at 7 feet marke	ed]
Stoop, Shopfront, Gallery, Arcade, Common Entry 5 foot [6 foot] sidewalk 13 foot [7 foot] continuous parkway	15 feet	
13 foot [7 foot] continuous parkway	Stoop, Shopfront, Gallery, Arcac	le,
	5 foot [6 foot] sidewalk	
Curb	13 foot [7 foot] continuous parkv	vay
	Curb	
Trees	Trees	
n/a	n/a	

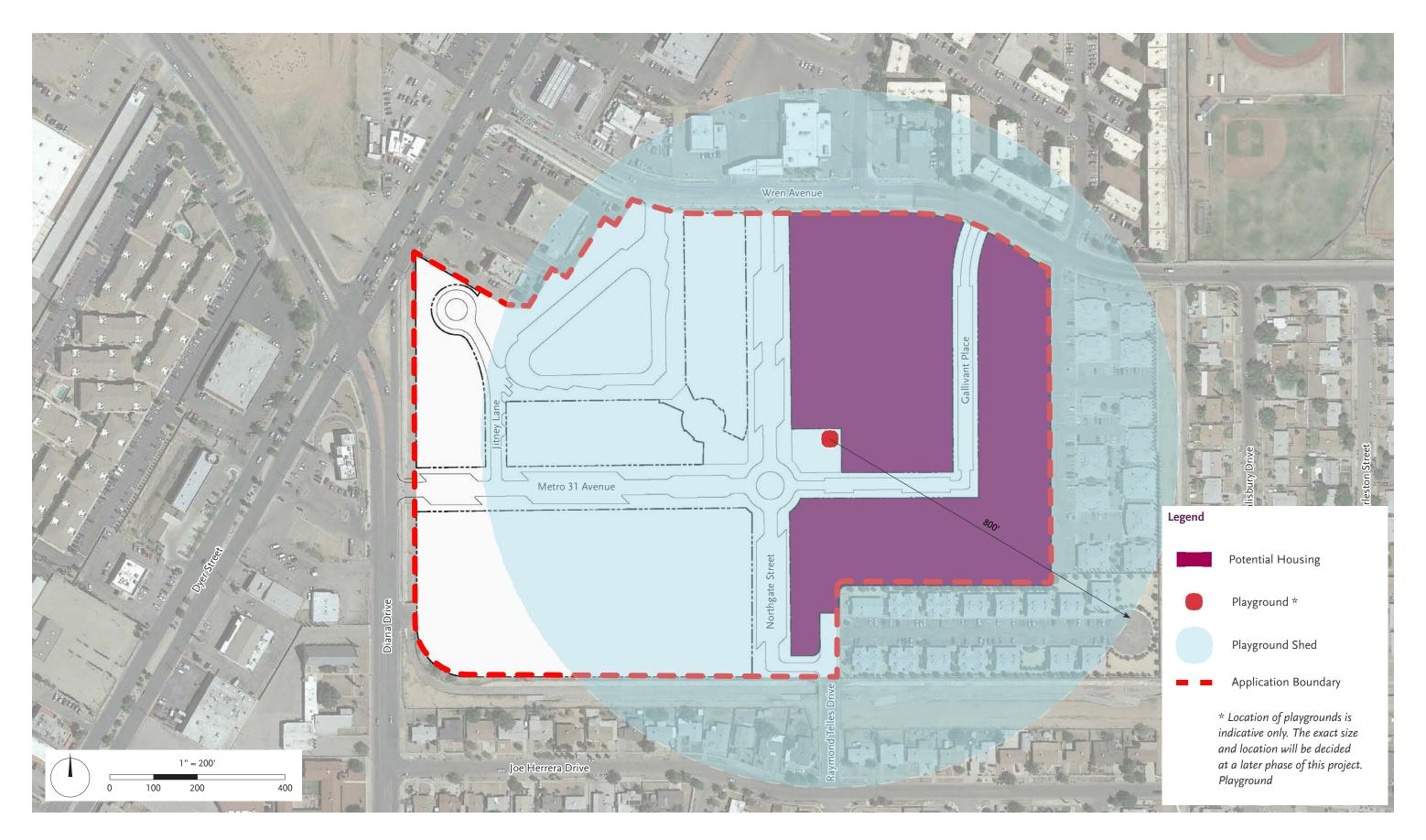
^{*} Modified to accommodate Sun Metro Buses



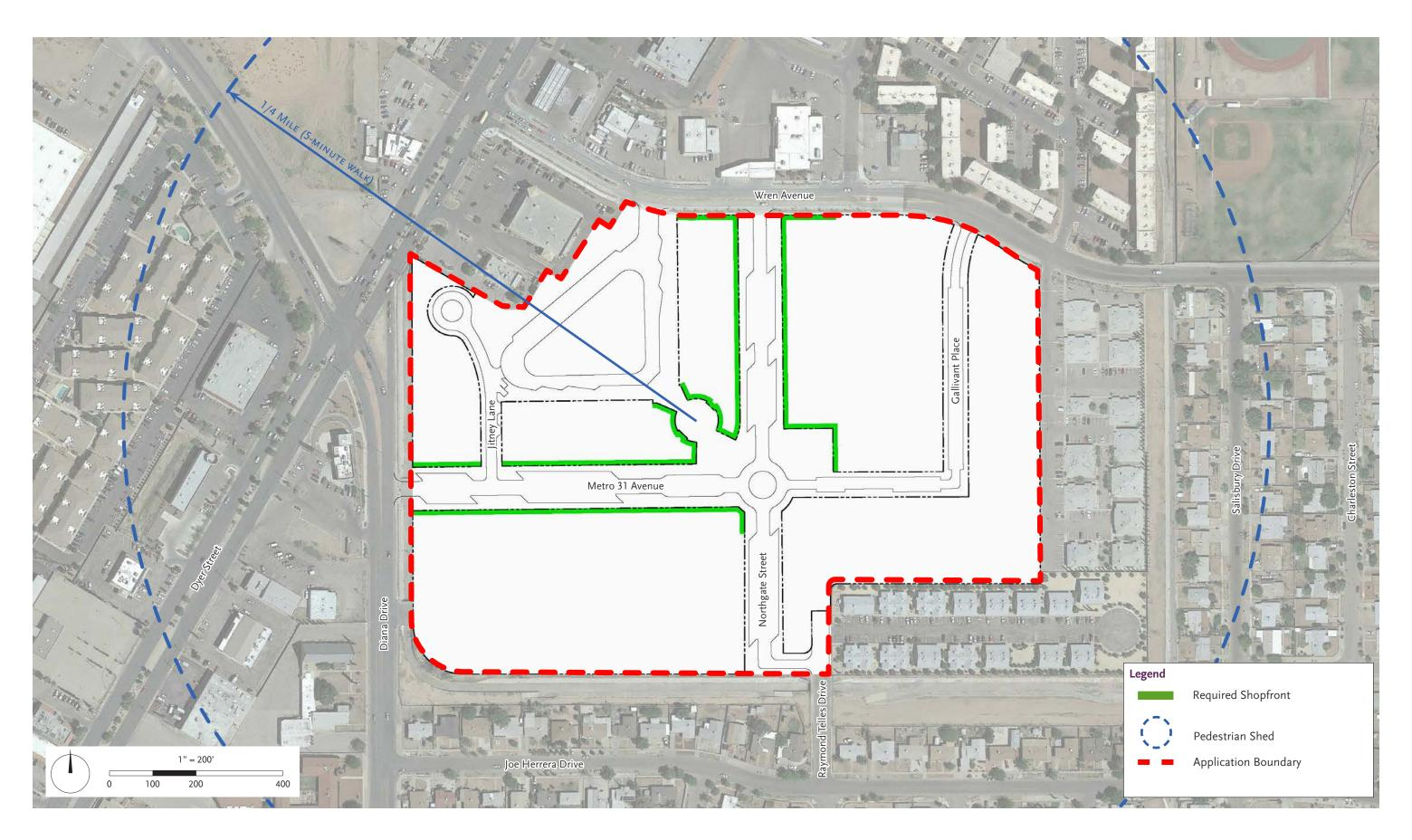




CIVIC SPACE AND BUILDINGS

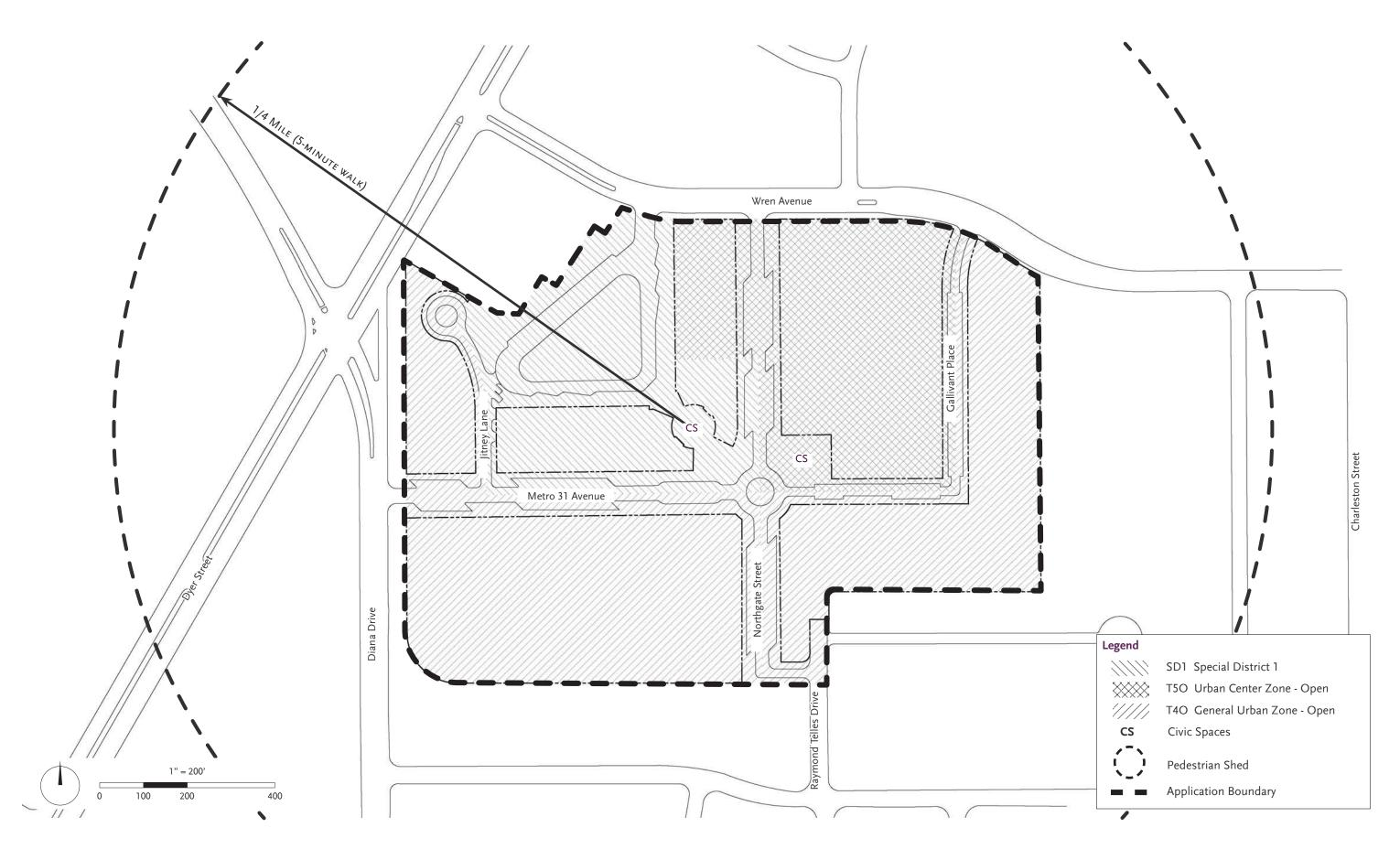


PLAYGROUNDS



SPECIAL REQUIREMENTS





BLACK AND WHITE COPY